

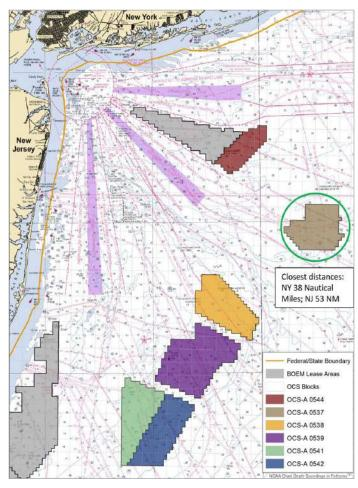
SURVEY WORK

Multiple vessels will conduct geophysical surveys in the Bluepoint Wind Lease Area (OCS-A 0537) starting in March 2023. Vessels will be in the Bluepoint Wind Lease Area for reconnaissance activities starting on March 8, 2023 but will not start the geophysical survey until mid-month. These activities will continue through much of 2023 and include activities in areas under consideration for offshore export cable routes.

A geotechnical survey campaign will also be coordinated with the geophysical activities in the Summer of 2023. Bluepoint Wind will provide an update for geotechnical survey activities in advance of their start.

Geophysical surveys will be used to characterize the seafloor and sub-bottom features using acoustic and magnetic technologies that use sound to chart the seabed, sub-seabed, and magnetic anomalies. The collection of this information will assist Bluepoint Wind in understanding seabed topography, submerged obstructions, seabed and subsurface materials classifications (e.g., texture), and the locations of potential historic or archaeological resources.

- Survey activities will be conducted in accordance with federal and state regulations and health & safety policies and procedures.
- Survey activities and locations will be posted to the Local Notices to Mariners in U.S. Coast Guard Districts 1 and 5.
- » Vessels will have Protected Species Observers (PSOs) on-board during geophysical surveys to identify protected species' presence and provide measures for the protection of marine wildlife.
- Survey vessels will conduct work activities in accordance with the need to respectfully coexist with fishermen and fisheries vessels, gear, and personnel.



BOEM Chart of Bluepoint Wind Lease (OSC-A 0537)

GET IN TOUCH:

Calvin Alexander

Sea Risk Solutions LLC Bluepoint Wind Fisheries Liaison

⊴ flo@

flo@bluepointwind.com

(L

908.967.2080

Lisa Wood

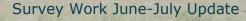
Stakeholder Manager Bluepoint Wind



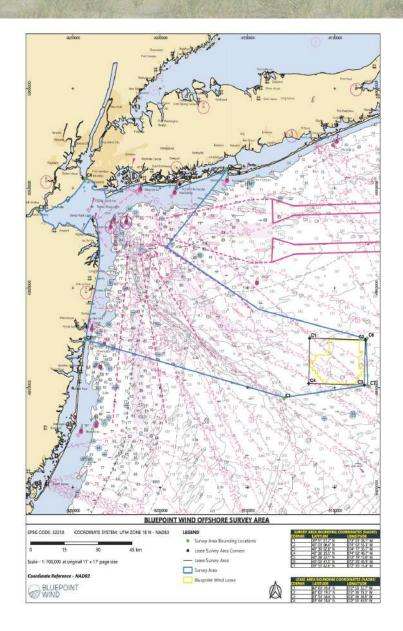
lisa.wood@bluepointwind.com



551.966.5645









The second of the second of

Vessel Name: Go Adventurer

MMSI: 368237180 Call Sign: WDM7780 Flag: USA [US] Length: 185 feet

Activity Start Date: Early March Area: Offshore Lease OCS-A 0537 Operation: 24 hours x 7 days



Vessel Name: Time and Tide

MMSI: 367585730 Call Sign: WDG9233 Flag: USA [US] Length: 52.5 feet

Activity Start Date: Early April
Area: Coastal and nearshore NJ and NY

Operation: Daylight hours



Vessel Name: Fugro Explorer

MMSI: 357456000 Call Sign: 3FEV9 Flag: USA [US] Length: 223.1 feet

Activity Start Date: August 1st, 2023 Area: BPW Lease Area (OCS-A-0537 Operation: Geotechnical Investigation



Vessel Name: Gerry Bordelon MMSI:

367637920

Call Sign: WDH6434 Flag: USA [US] Length: 170.5 feet

Activity Start Date: Early April
Area: Coastal and nearshore NJ and NY

Operation: 24 hours x 7 days



Vessel Name: Regulus MMSI: 338060000 Call Sign: WDG8927 Flag: USA [US] Length: 272.3 feet

Activity Start Date: July 14th, 2023 Area: BPW Lease Area (OCS-A-0537 Operation: Geotechnical Investigation